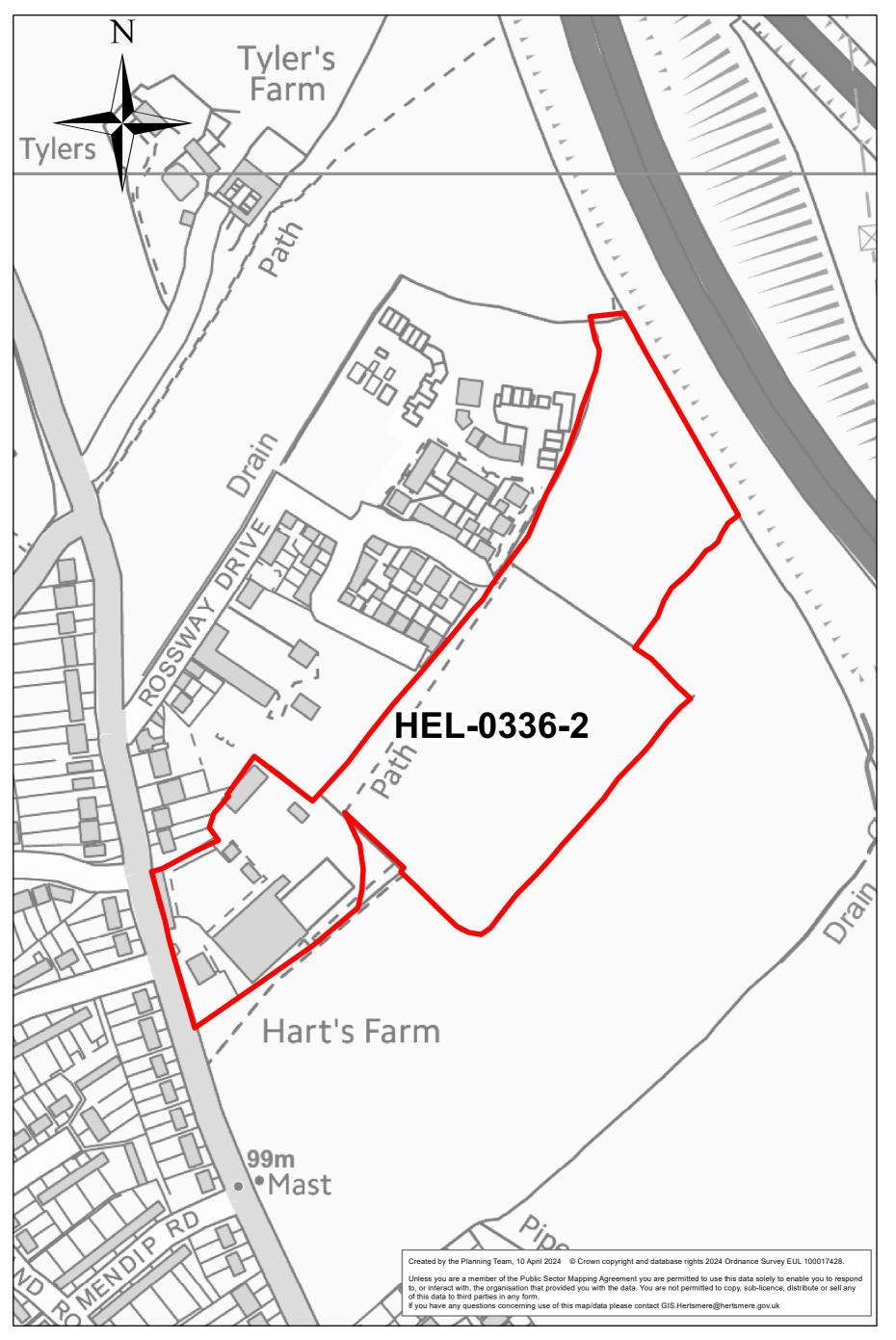
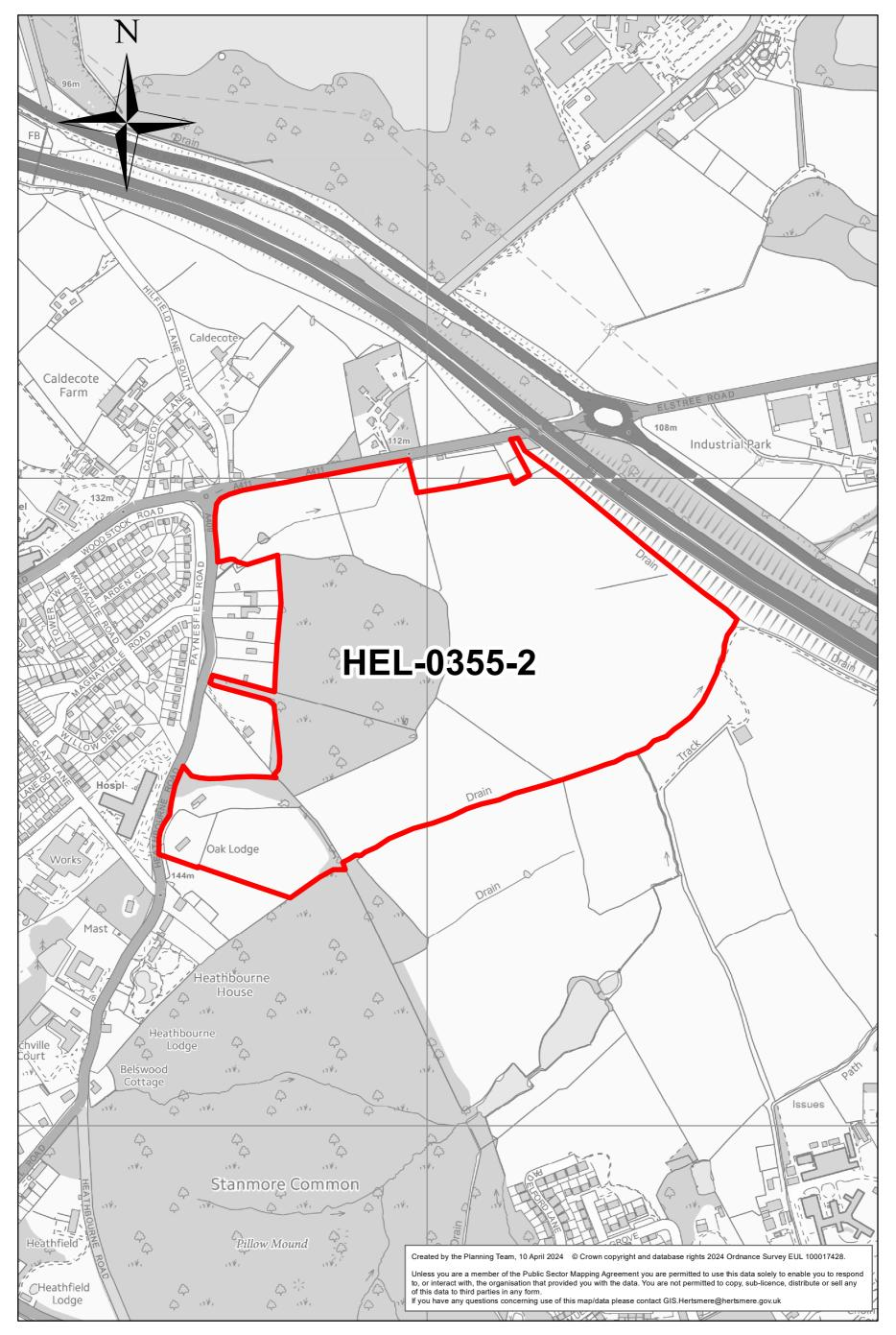

Site: HEL-0336-2 Location: Harts Farm, Little Bushey Lane



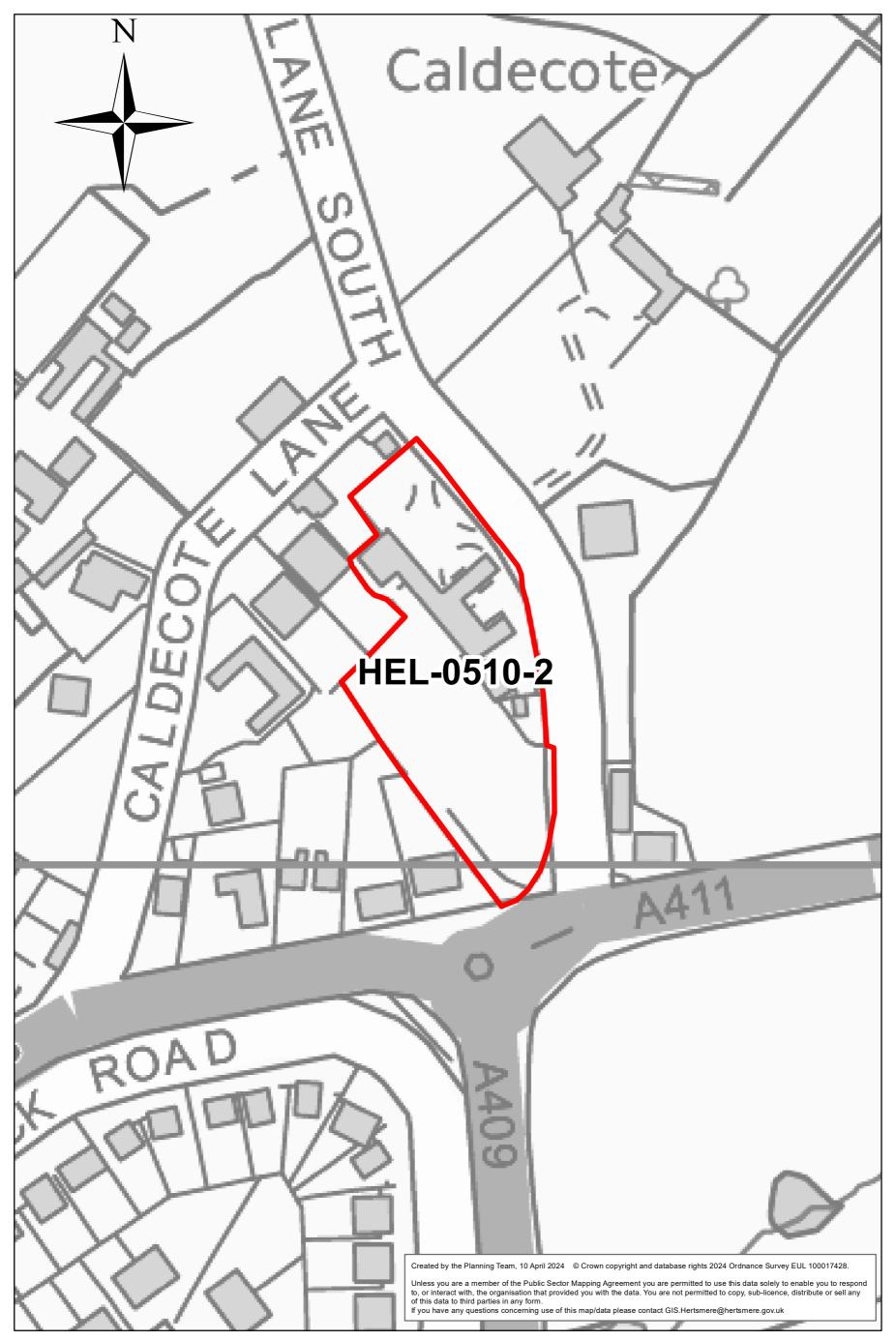


Site: HEL-0355-2 Location: B4 Heathbourne Green, Bushey

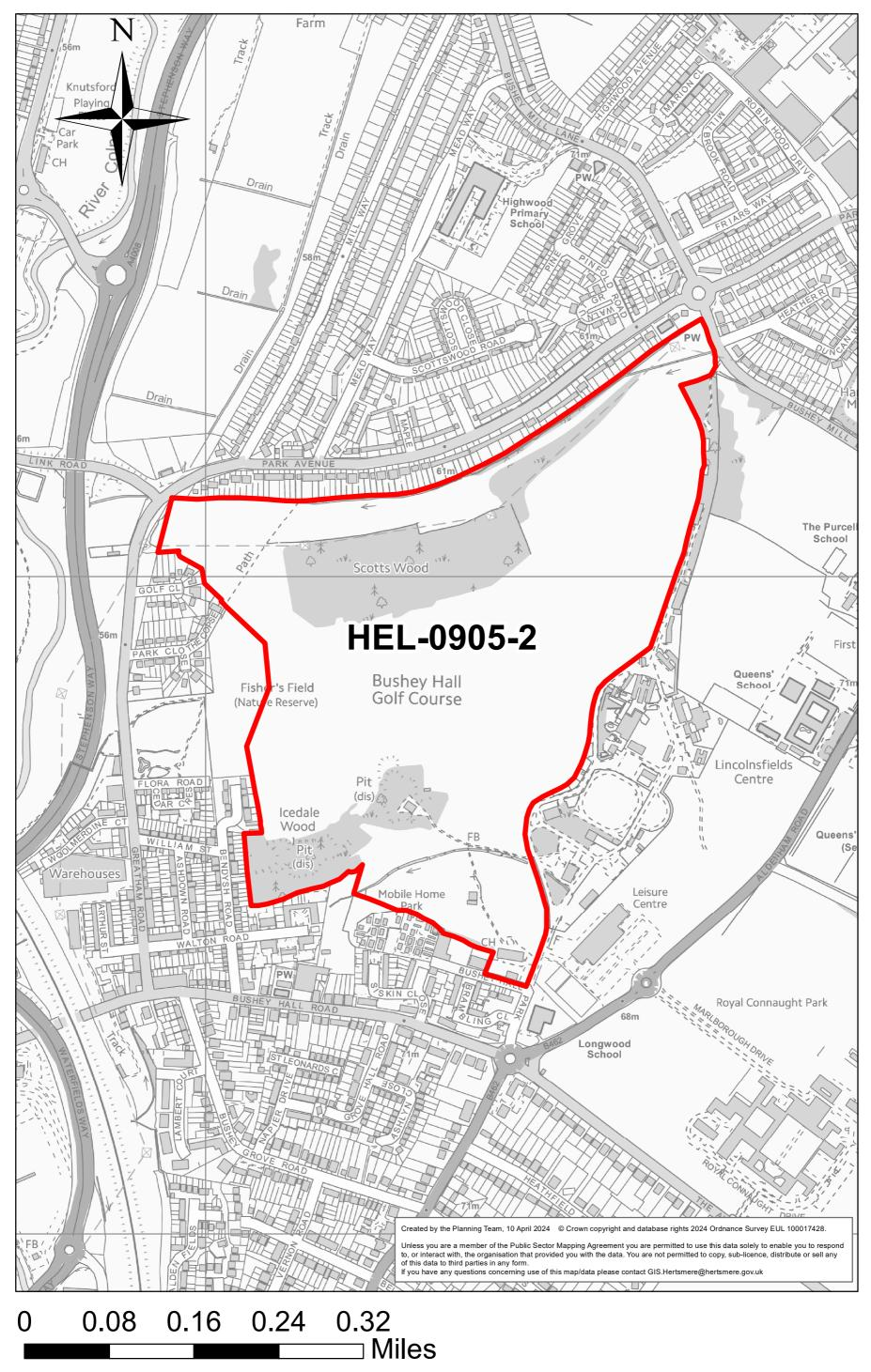




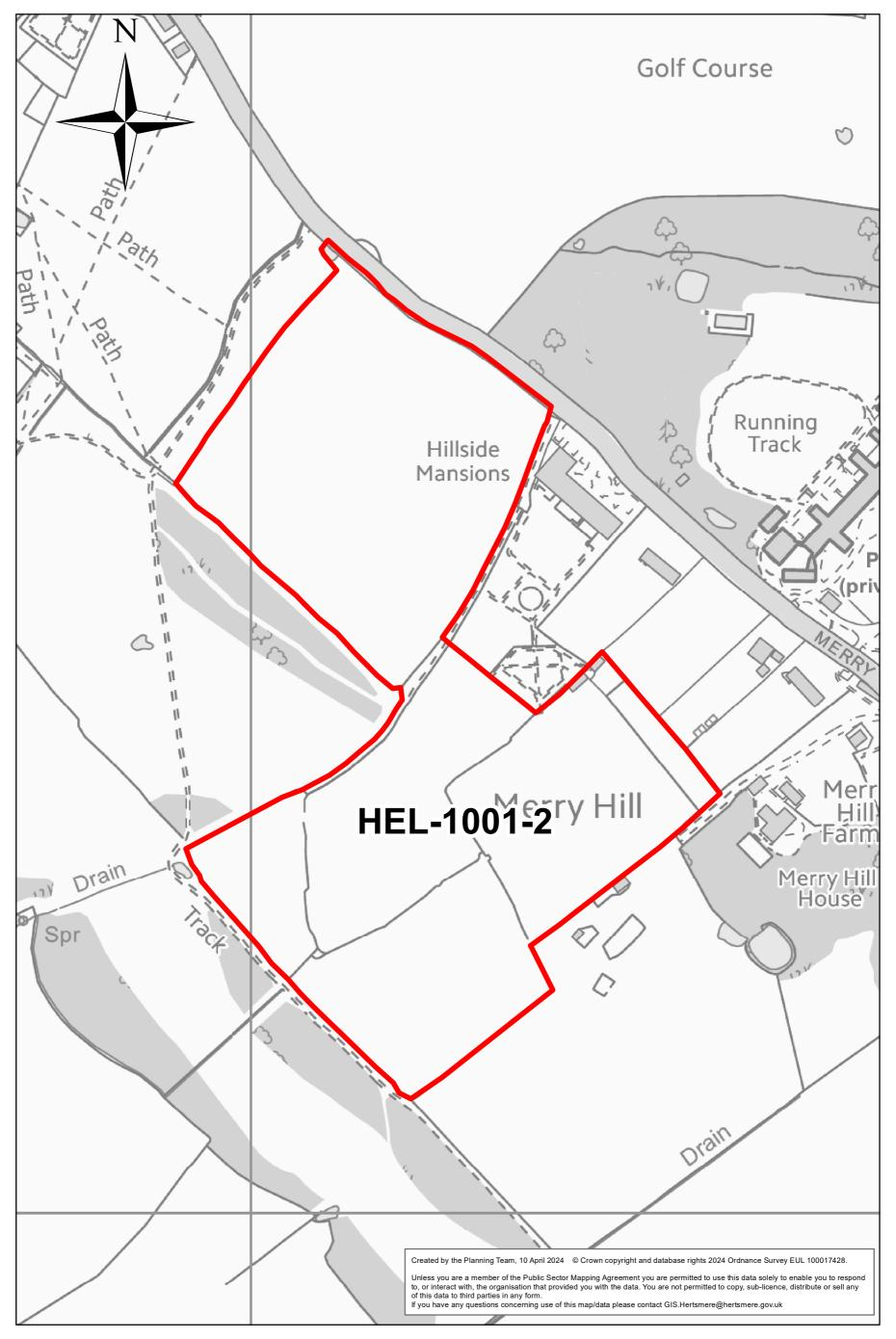
Site: HEL-0510-2 Location: Melbury Stables, Hilfield Lane South



Site: HEL-0905-2 Location: Bushey Hall Golf Club, Bushey Hall Drive

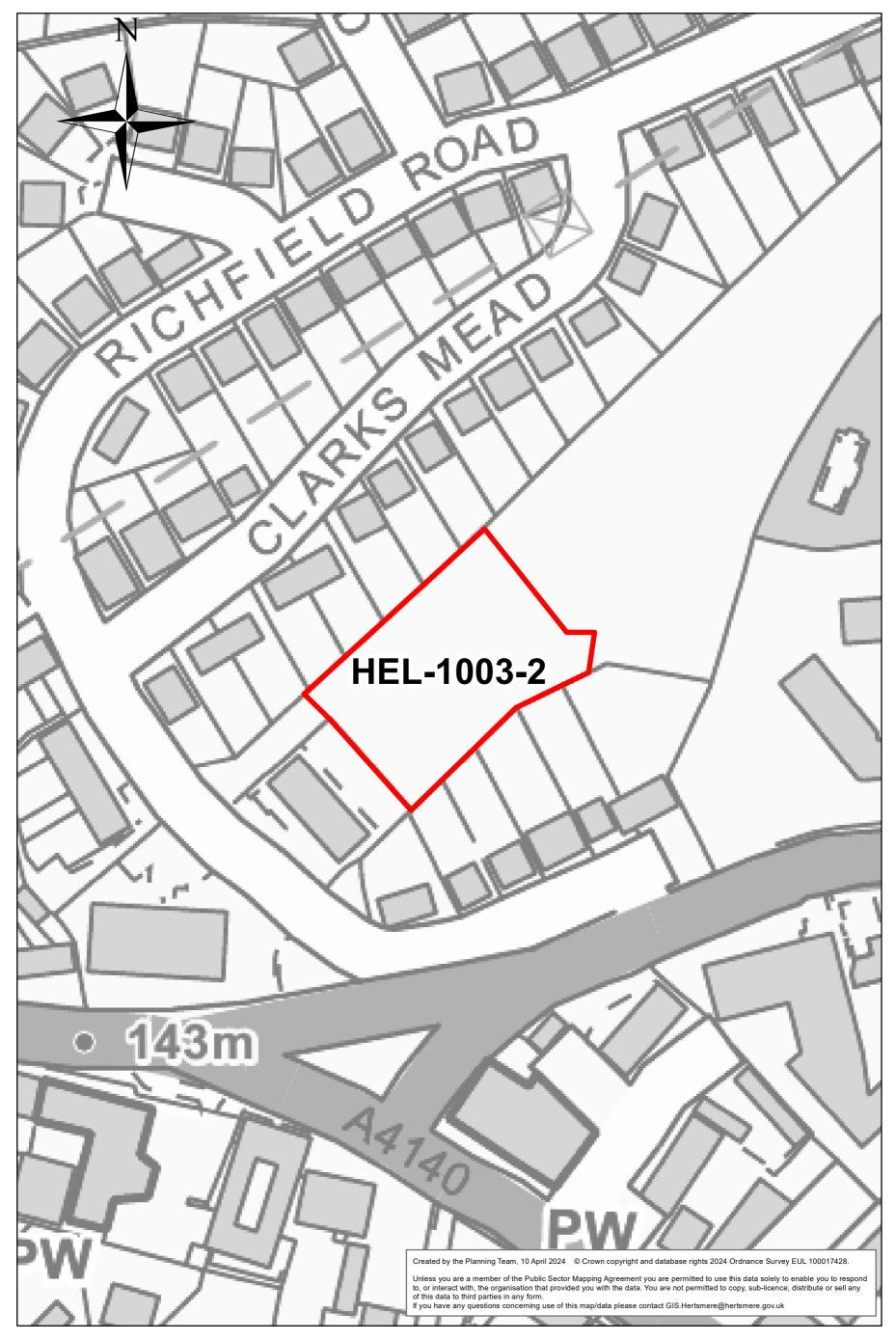


Site: HEL-1001-2 Location: Land to South East of Merry Hill Road

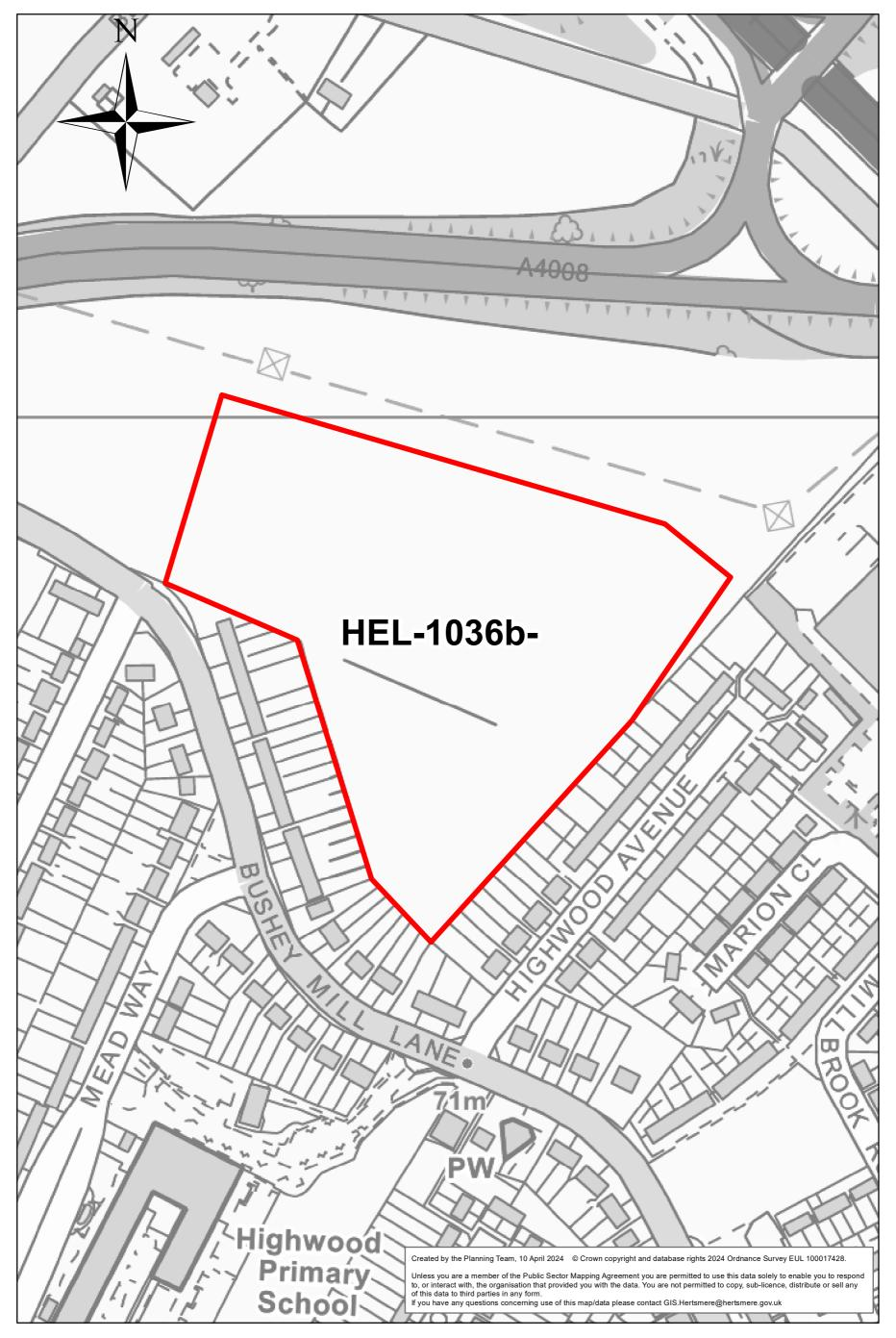




Site: HEL-1003-2 Location: Land at Magnolia Drive

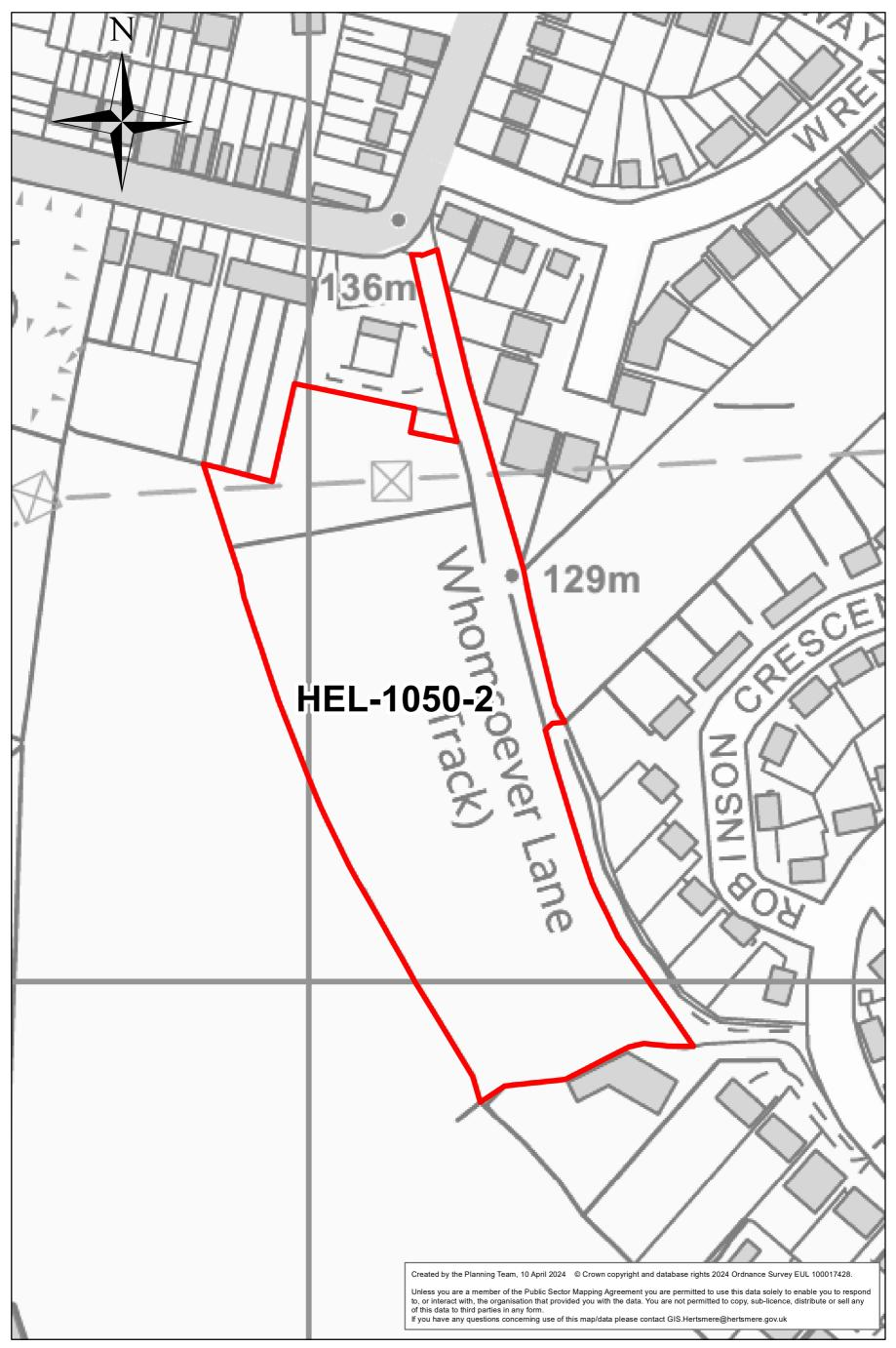


Site: HEL-1036b-Location: Land at Stephenson Way, Bushey



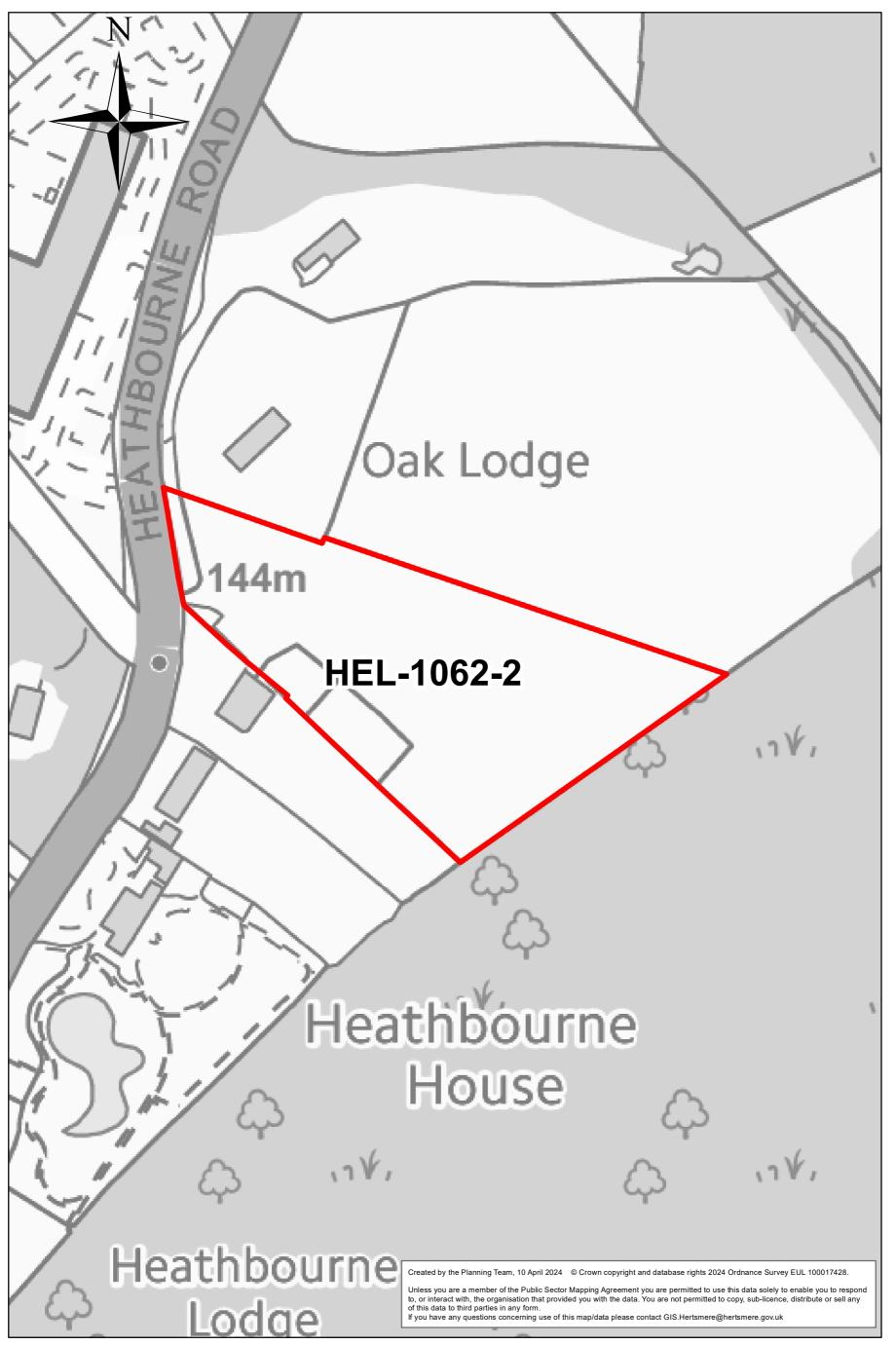
0 0.025 0.05 0.075 0.1 Miles


Site: HEL-1050-2 Location: Land South of Merry Hill Road, Bushey



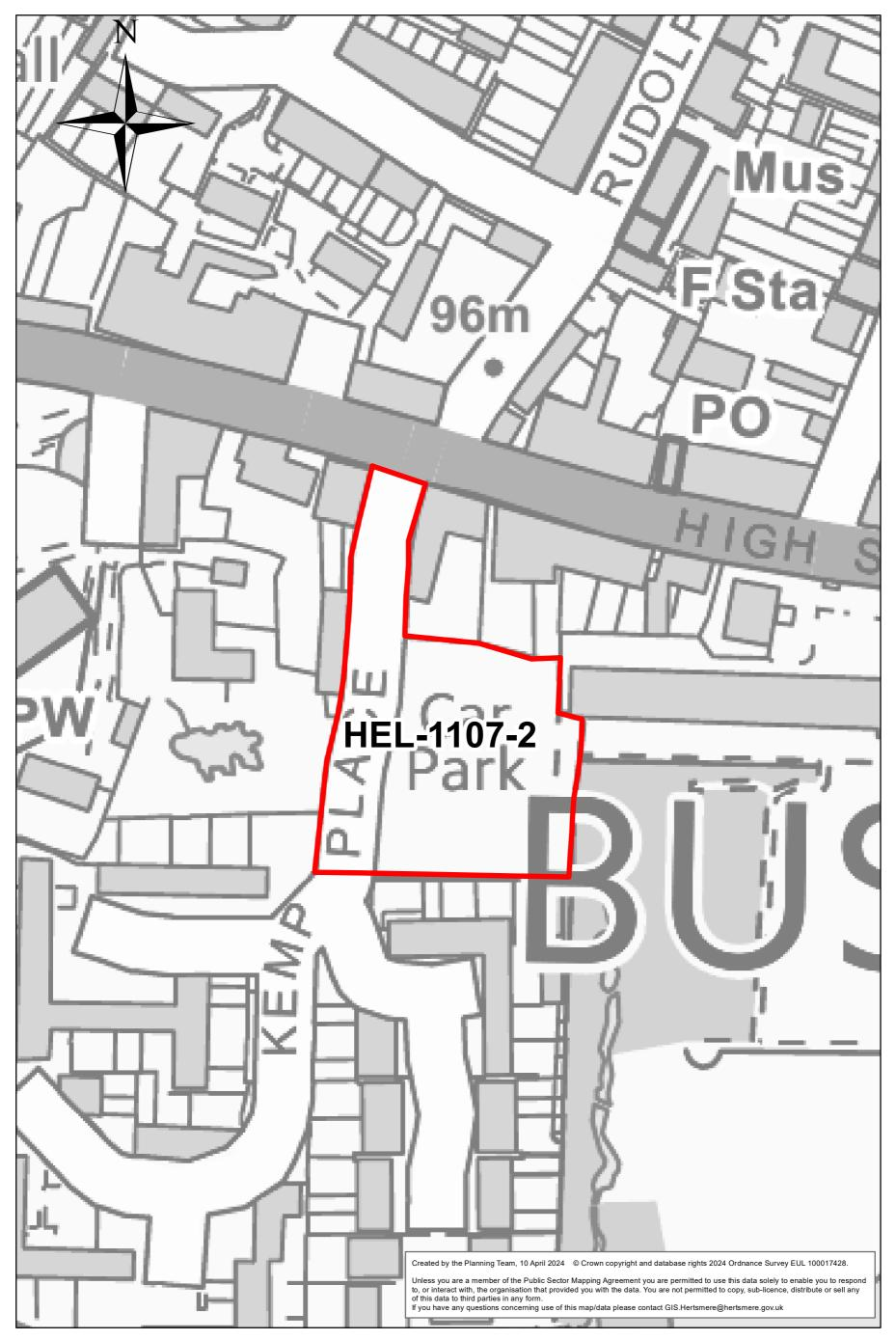


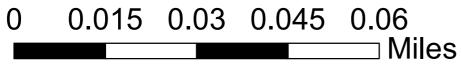
Site: HEL-1062-2 Location: Land Between Heathbourne Cottage and Oak Lodge, Bu



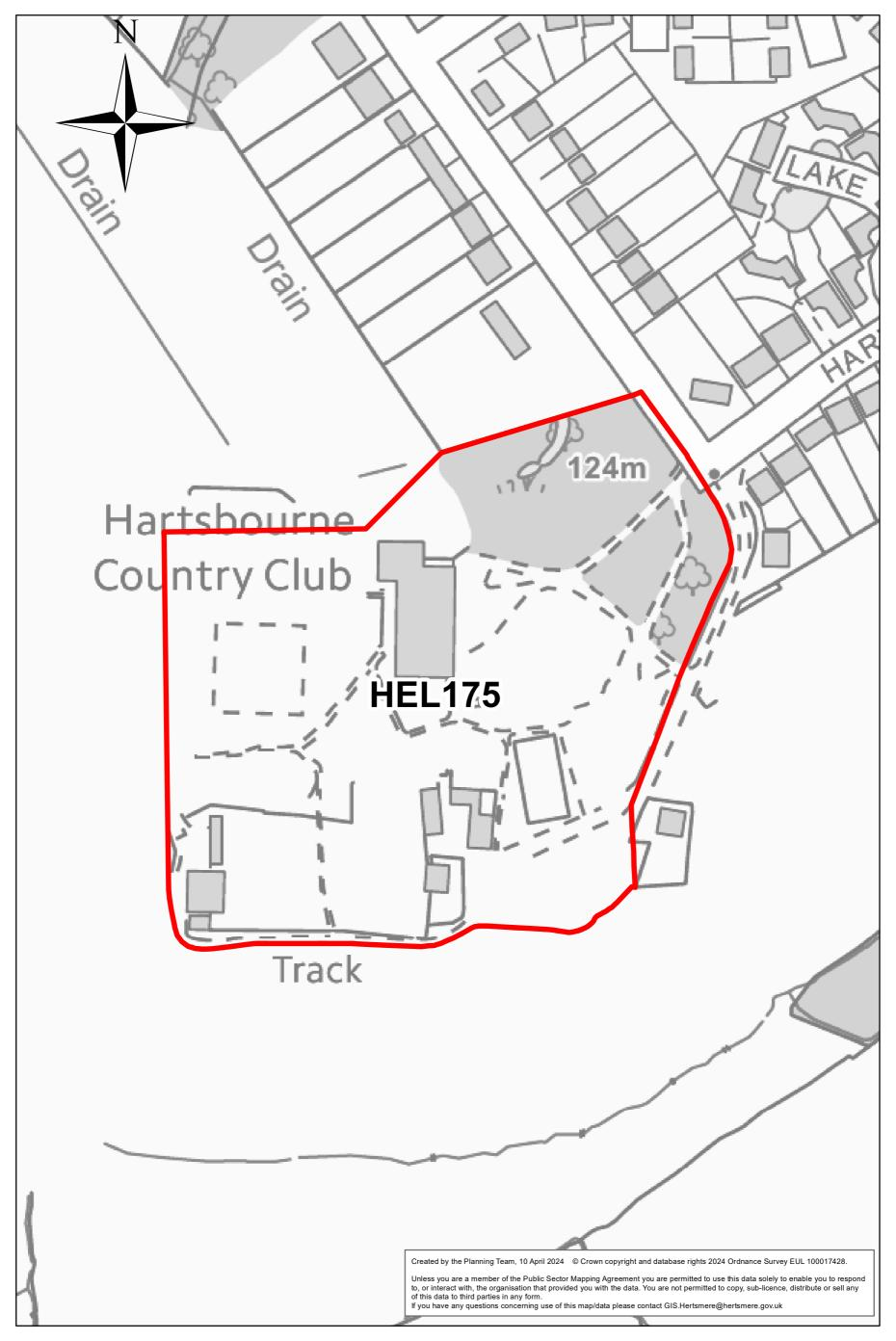


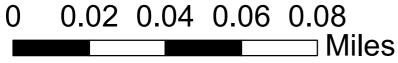
Site: HEL-1107-2 Location: Kemp Place Car Park



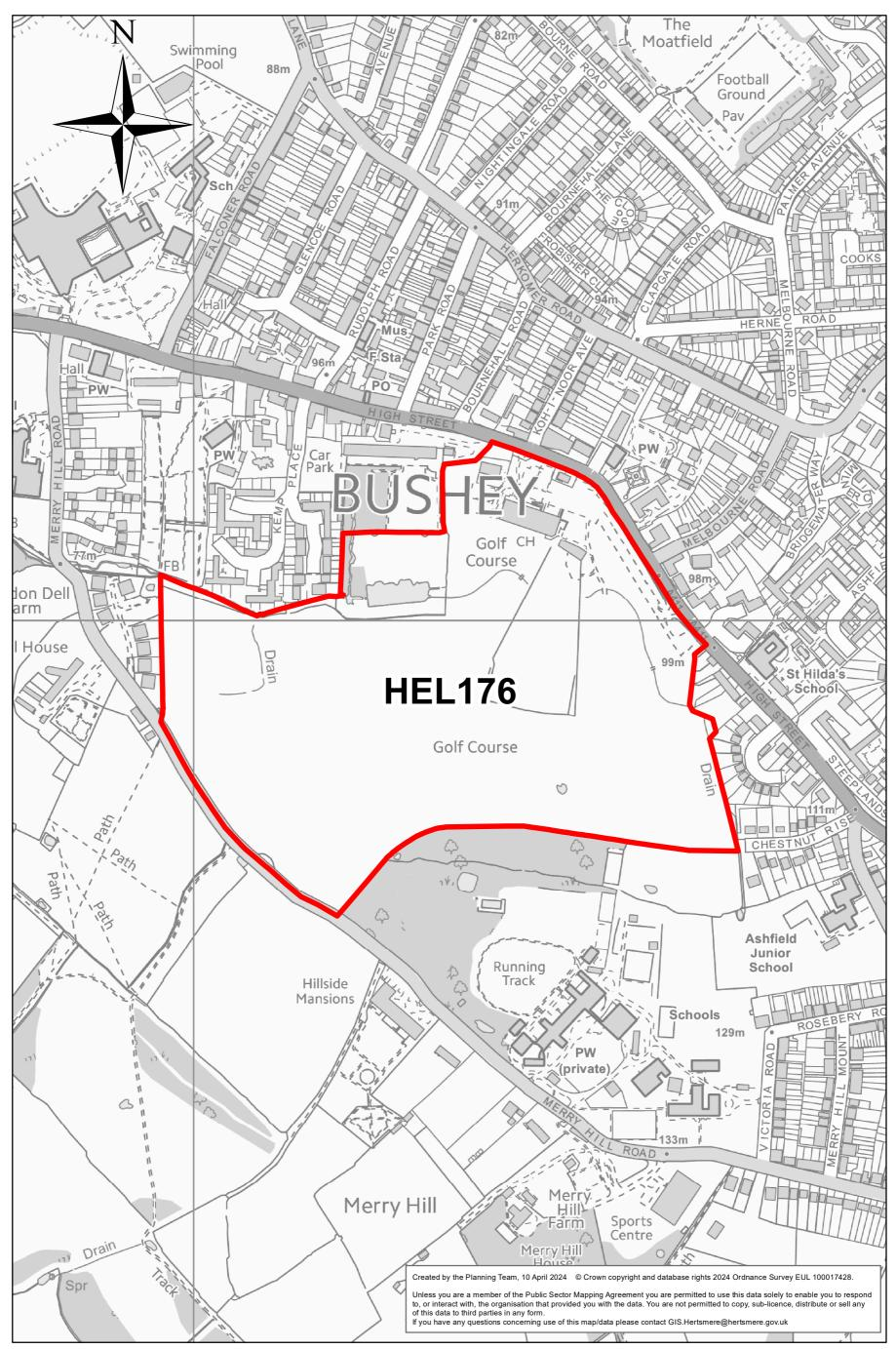


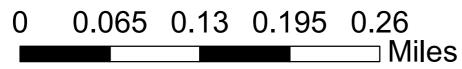
Site: HEL175 Location: Hartsbourne Country Club



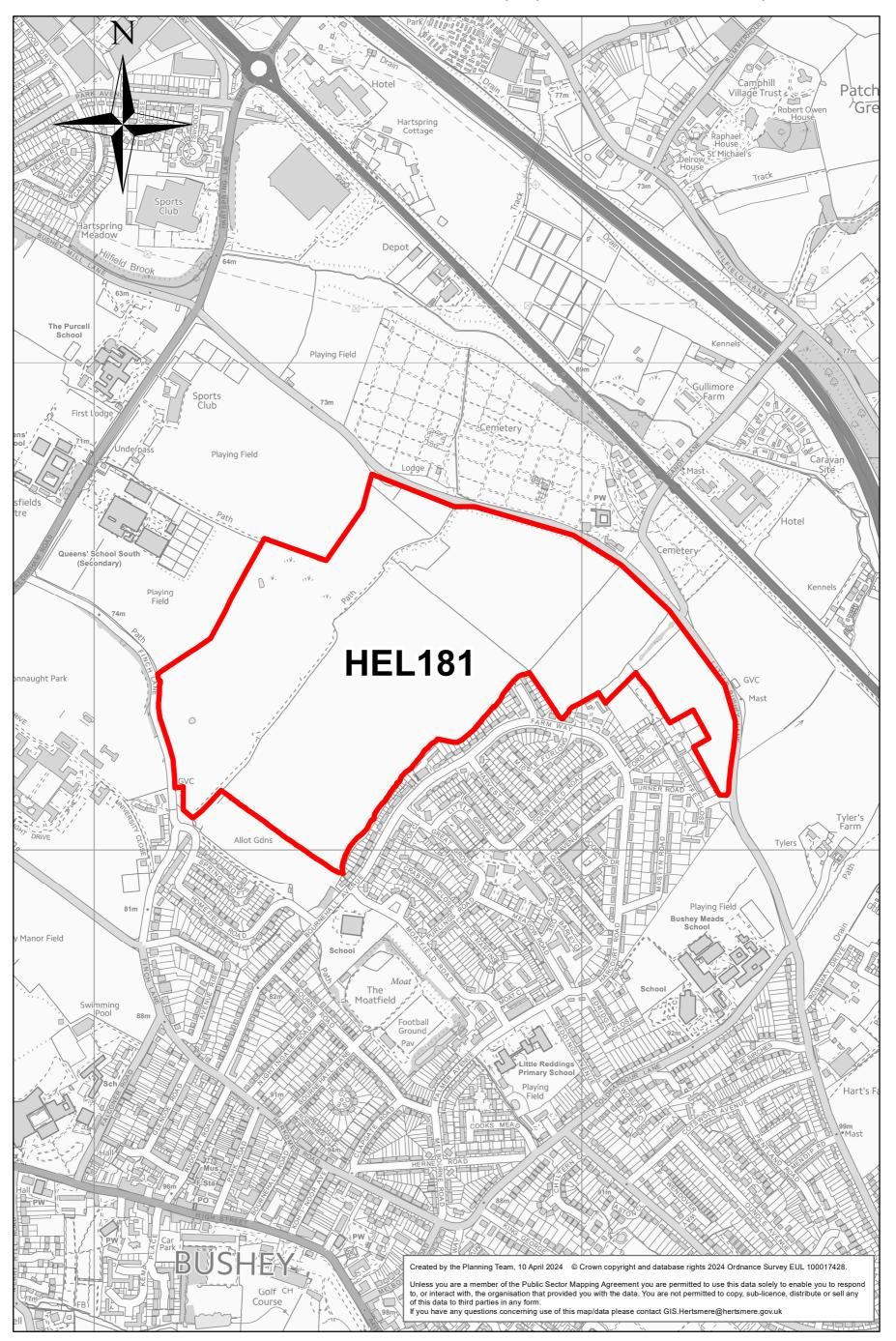


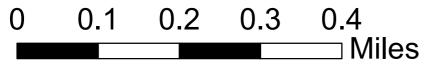
Site: HEL176 Location: Former Bushey Golf and Country Club



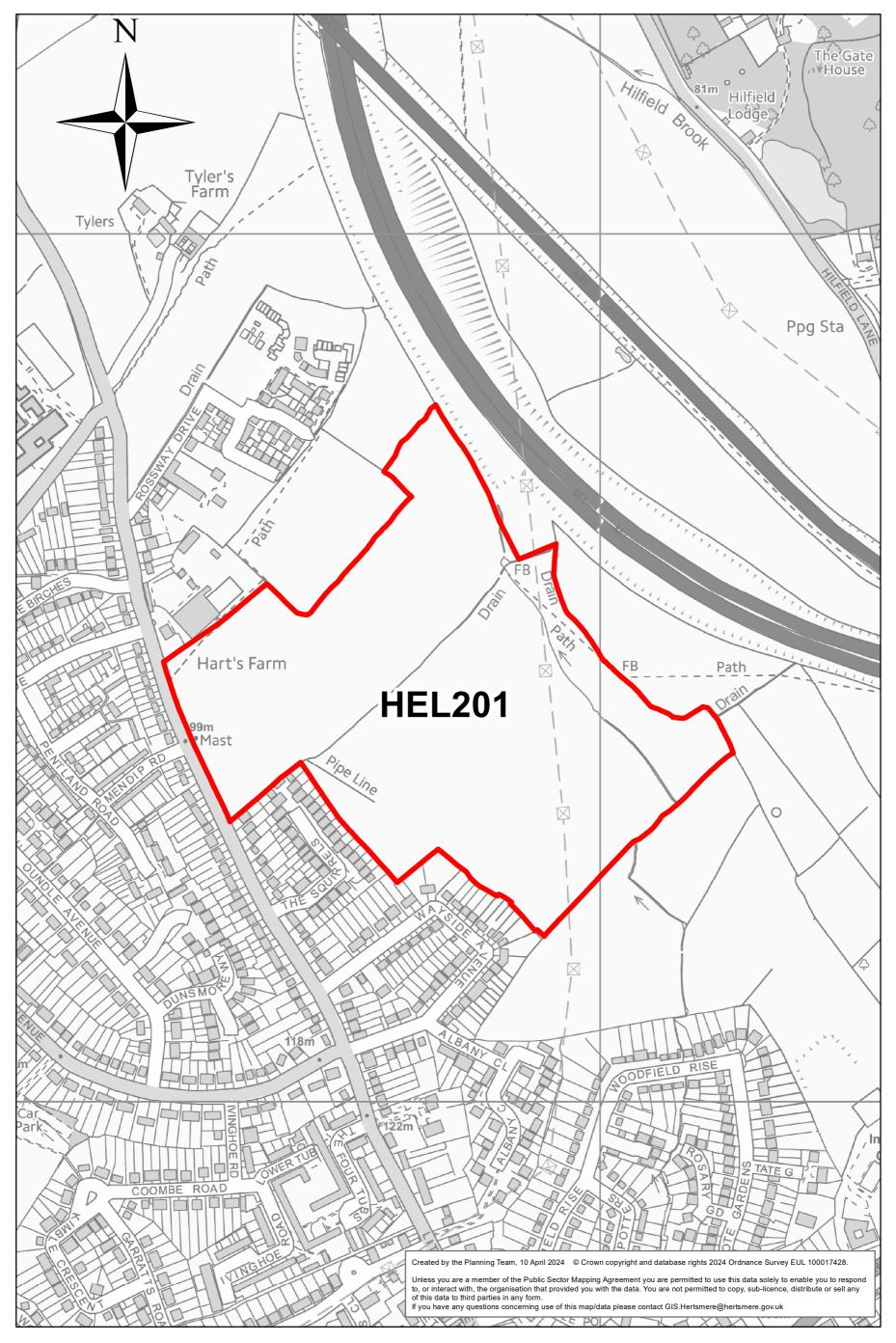


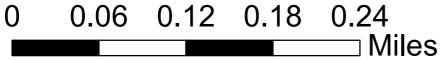
Site: HEL181 Location: Land north of Farm Way (Compass Park)



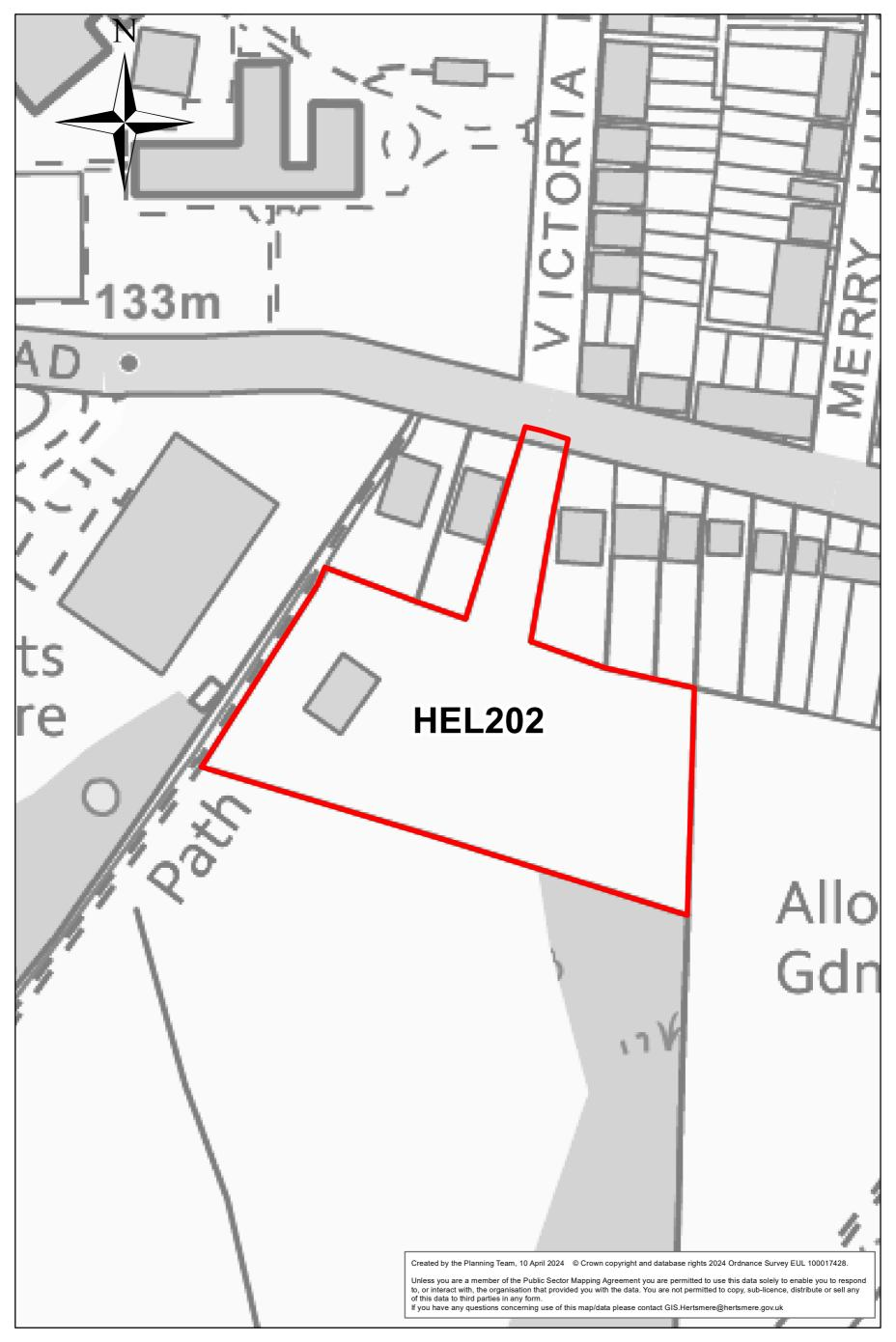



Site: HEL201 Location: Land at Little Bushey Lane



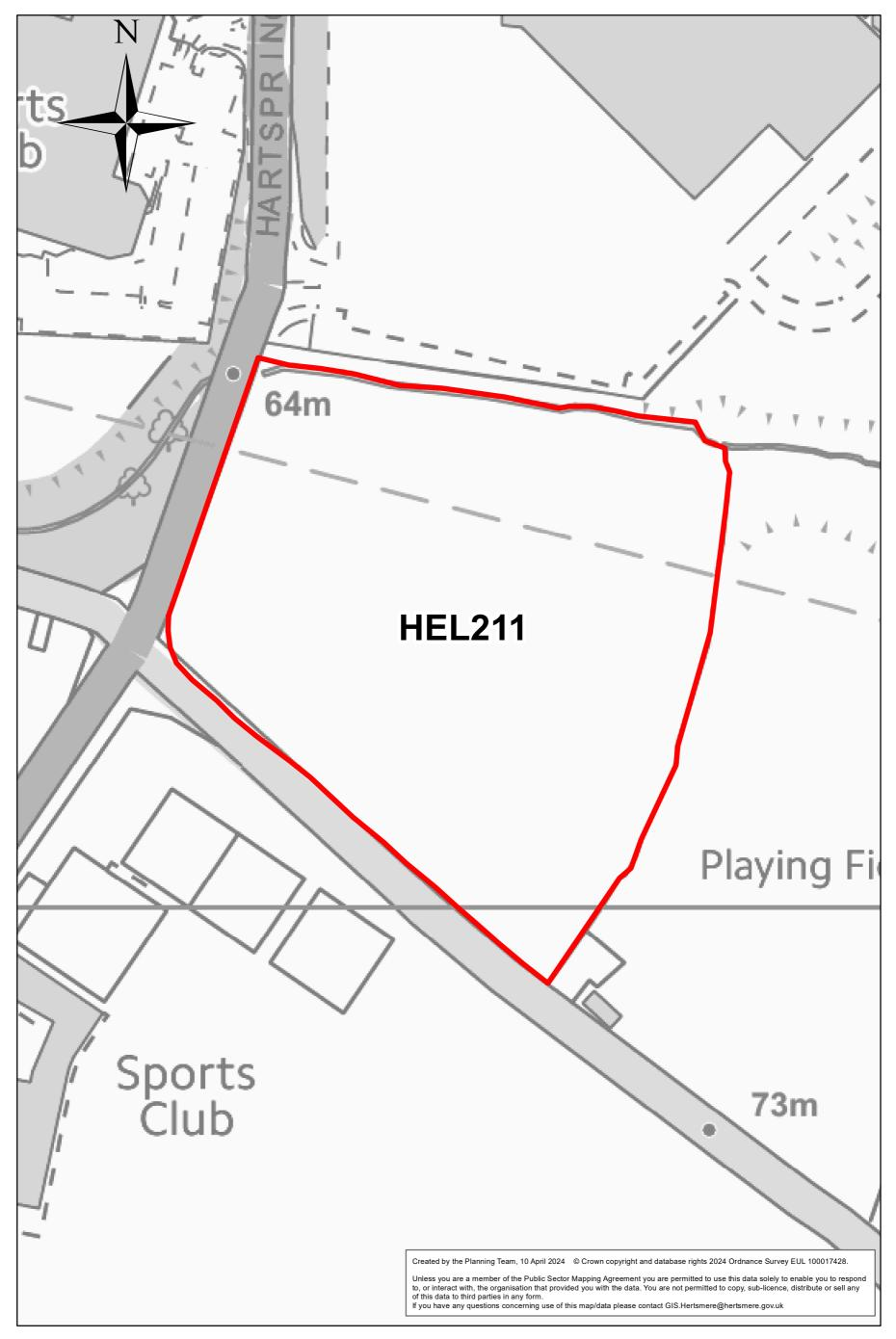


Site: HEL202 Location: Site at Merry Hill Road



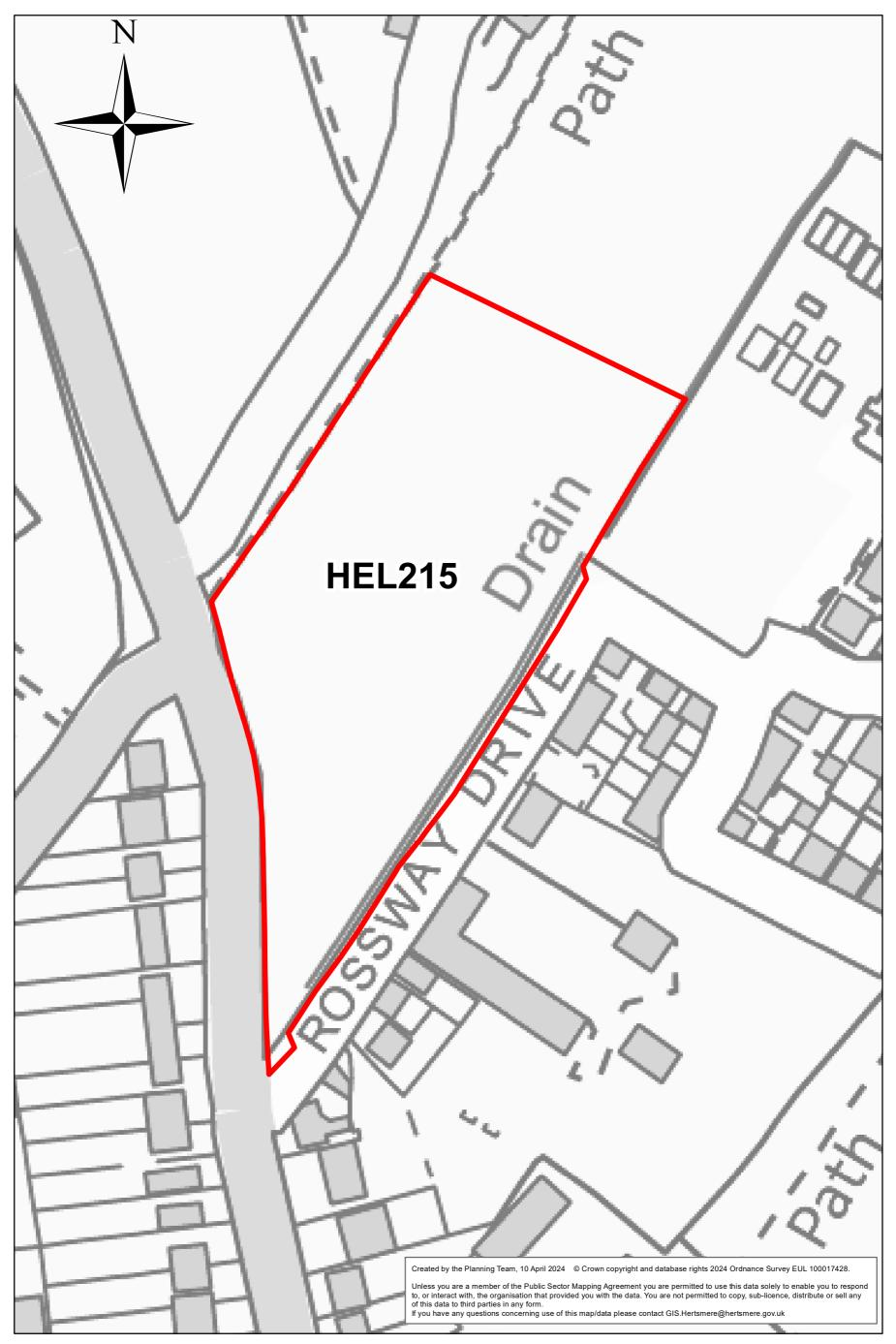


Site: HEL211 Location: Land North of Little Bushey Lane

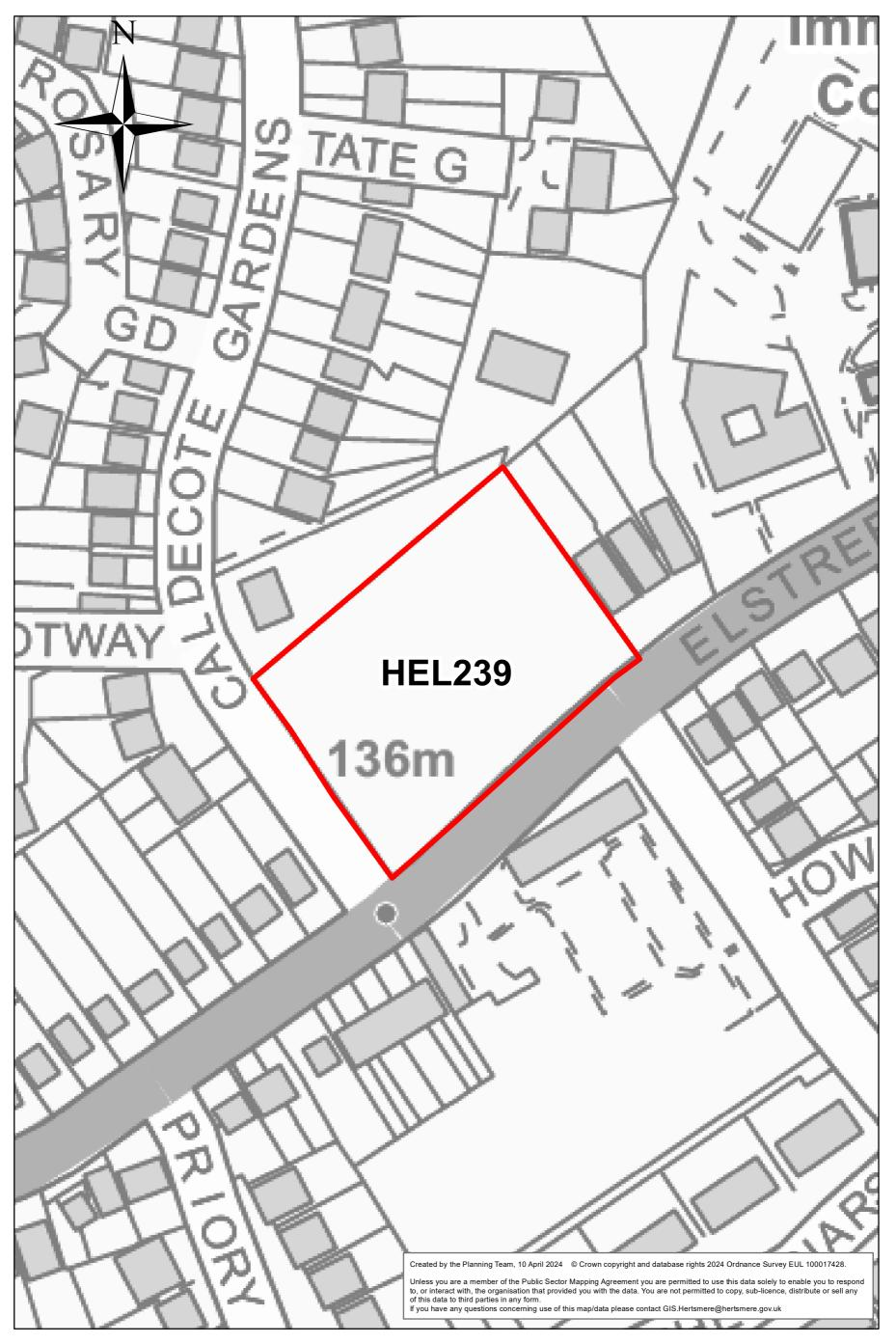




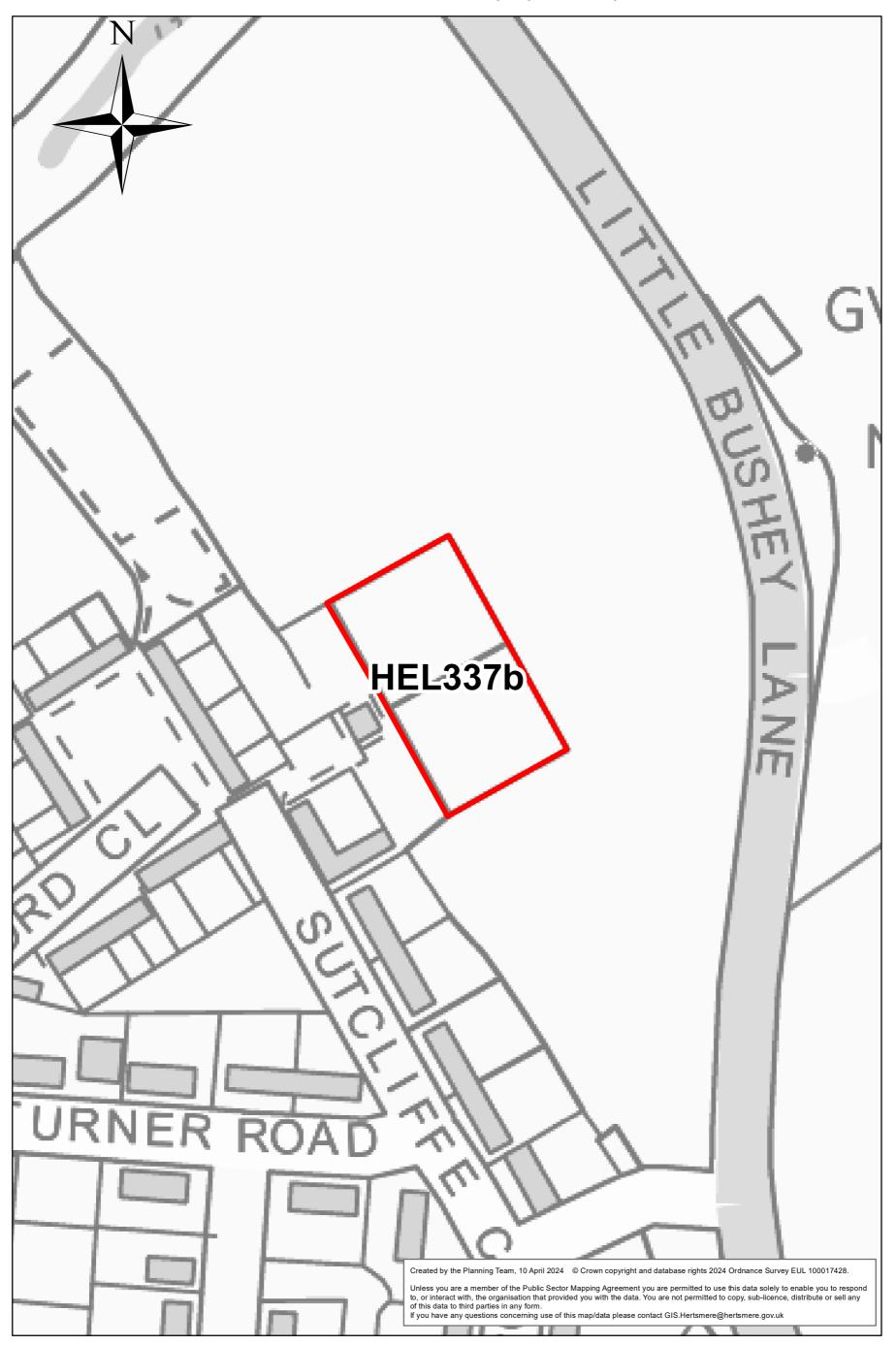
Site: HEL215 Location: Land to the West of Rossway Drive



Site: HEL239 Location: The Paddock, Elstree Road



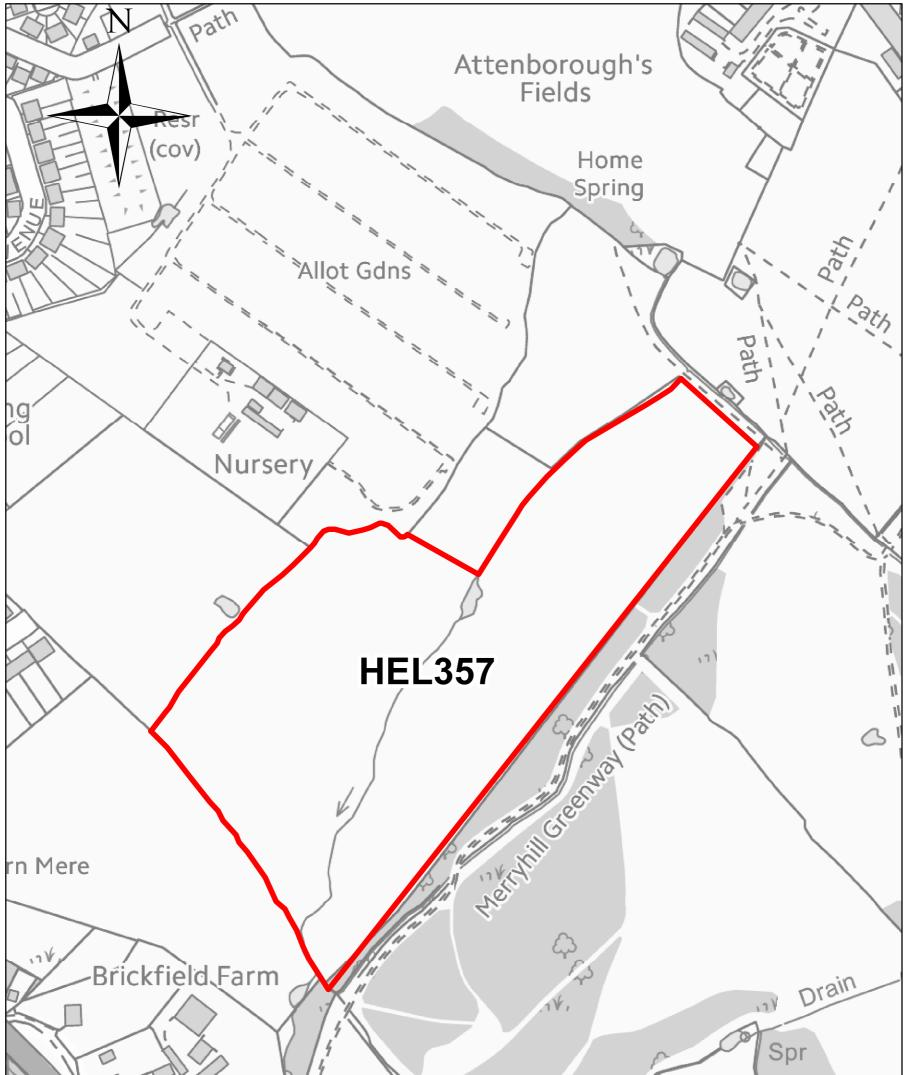
Site: HEL337b Location: Land East of Farm Way (site 2)



Site: HEL337c Location: Land east of Farm Way (Site 1)



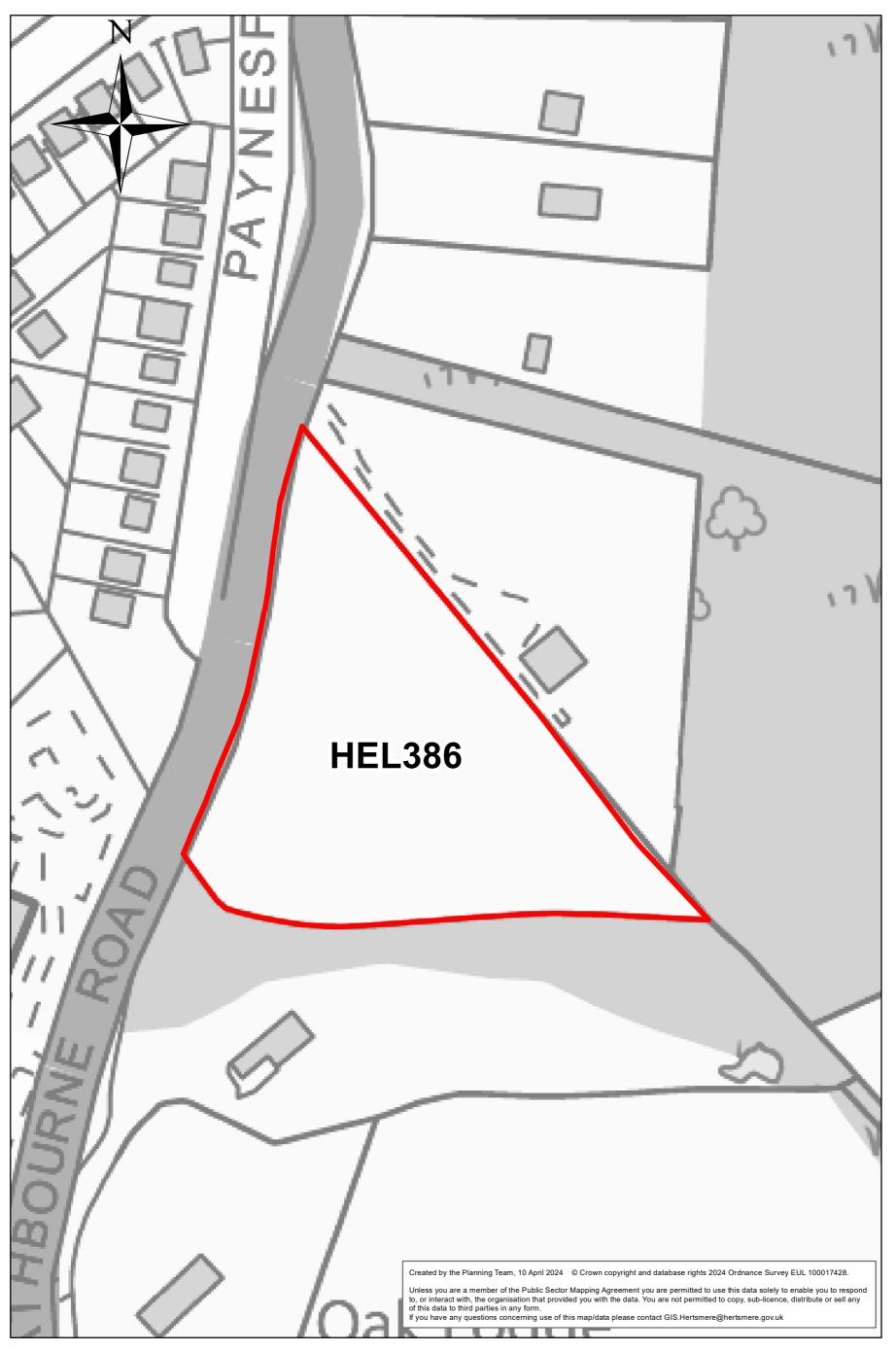
Site: HEL357 Location: Oxhey Lane



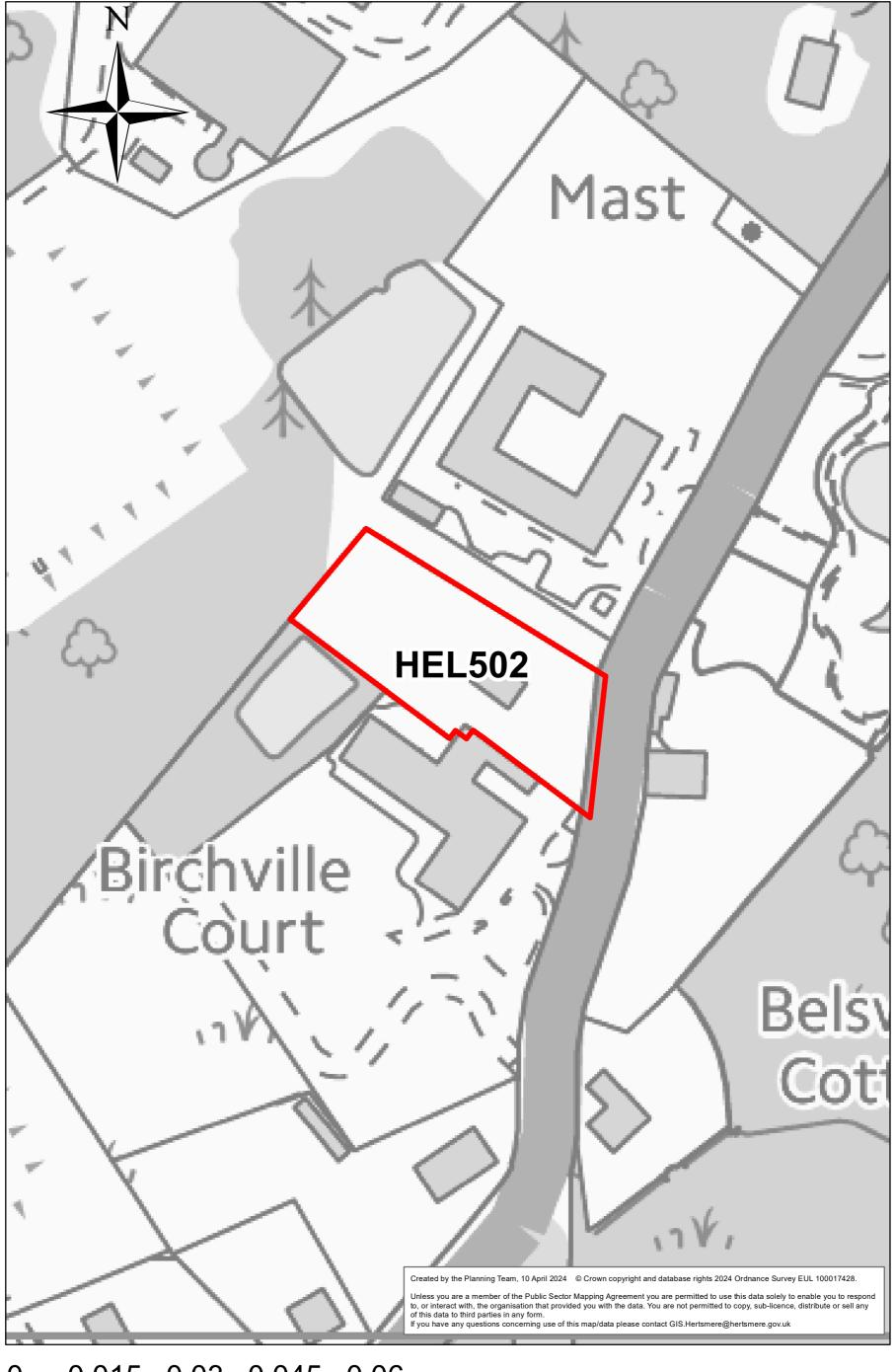
76m	
Wood	
PER HITCH	Created by the Planning Team, 10 April 2024 © Crown copyright and database rights 2024 Ordnance Survey EUL 100017428. Unless you are a member of the Public Sector Mapping Agreement you are permitted to use this data solely to enable you to respond to, or interact with, the organisation that provided you with the data. You are not permitted to copy, sub-licence, distribute or sell any of this data to third parties in any form. If you have any questions concerning use of this map/data please contact GIS.Hertsmere@hertsmere.gov.uk

0 0.035 0.07 0.105 0.14 Miles

Site: HEL386 Location: Gravel allotments, Heathbourne Road



Site: HEL502 Location: Birchville Cottage



Site: HEL505 Location: Greenacres

