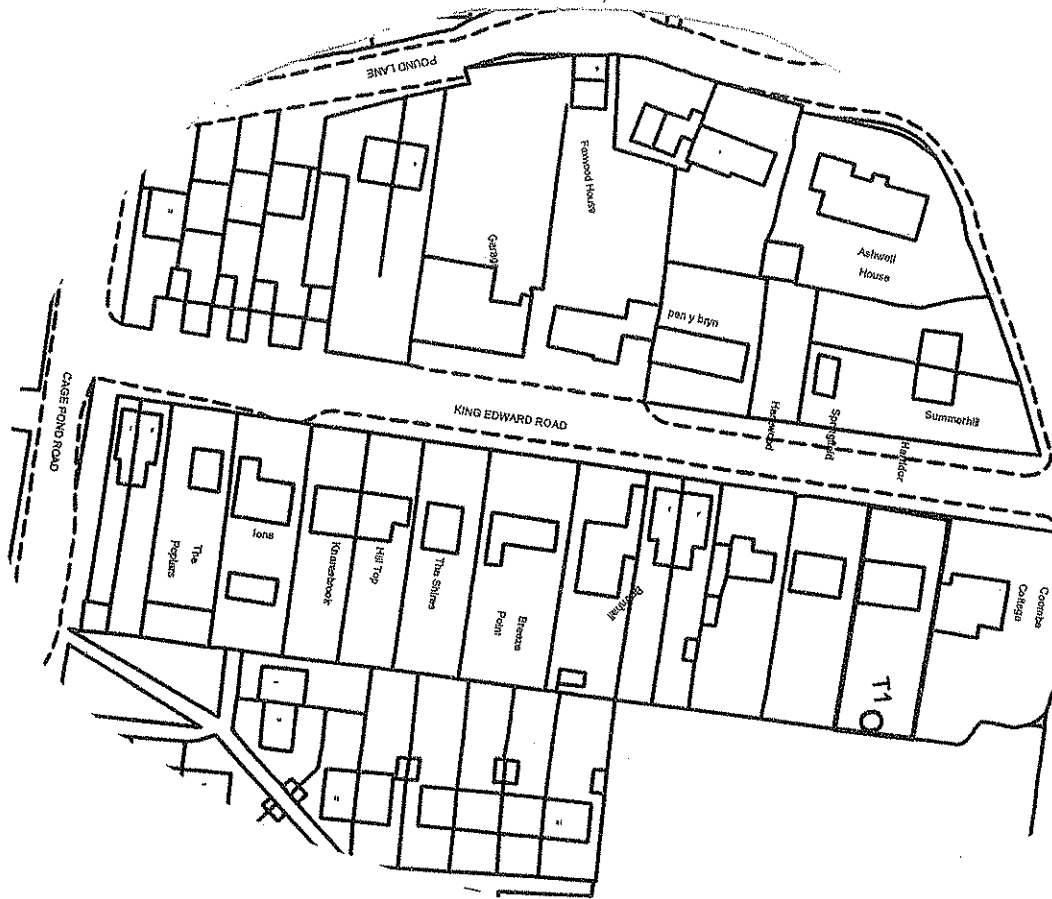




Plan referred to in  
THE HERTSMERE (Harridor, King Edward Road, Shenley, Herts)  
TREE PRESERVATION ORDER No 1076 / 2002



Byl. W. L.

Reproduced from the Ordnance Survey mapping with the permission of the Controller of Her Majesty's Stationary Office.  
© Crown Copyright reserved. Unauthorised reproduction infringes Crown copyright and may lead to prosecution or civil proceedings.  
Licence Number LA073239 (Hertsmere, 2001).

No	TYPE
T1	AUSTRIAN PINE
	



HERTSMERE  
BOROUGH COUNCIL  
Civic Offices  
Borehamwood  
Herts. WD6 1WA

SCALE 1:1250	DATE 27.11.2002
SW	CHECKED CH
DRAWING No	

TP 828