

Employment Land Call for Sites 2021 Site Questionnaire

Hertsmere Borough Council is currently identifying land available for potential future economic development over the next 15 years to inform the preparation of its new Local Plan.

To assist the Council in determining whether additional sites are potentially available, suitable, or achievable for economic development, please complete and return this questionnaire. All sites should be at least 0.25ha in size or capable of accommodating 500m² of floorspace and be for uses that support economic development, in the form of offices, industrial, storage and distribution and other employment activities which are currently defined in <u>Policy CS10 of our Core Strategy</u>.

Completed questionnaires should be returned by email to <u>local.plan@hertsmere.gov.uk</u>. If you are sending large attachments, please either send the information in separate emails which do not exceed 10mb in size or if this is not possible, you should use our secure file transfer site. Details of this are available on request.

Please use a separate form for (1) each site submitted and (2) each land use or proposal. You should also include a plan clearly identifying the site boundary in red. Further information is available in our FAQs.

Please note that information on sites considered through the land availability assessment process will be openly available to the public and the information submitted will <u>NOT</u> be treated as confidential.

Inclusion in and assessment through this process, including through any update of the Housing and Economic Land Availability Assessment (HELAA) does not guarantee planning permission for nor imply the designation or allocation of any site for development.

1. CONTACT DETAILS
Owners Details (required):
Name:
Address:
Postcode:
Tel No:
Email Address:

Agent's Details: (if applicable) *Name:*

Address:

Postcode:

Tel No:

Email Address:

2. SITE DETAILS

Please include a plan clearly showing the exact location, and boundaries (marked in red) of the site. Forms submitted without a site plan will not be considered.

Site Address including postcode: Hilfield Farm Hilfield Lane Aldenham Watford Hertfordshire WD25 8DD

OS Grid Reference (if known): TQ150965

Site Area (Hectares):

2.2

Land ownership (if you are not the owner): Owner

3. CURRENT AND POTENTIAL USE

a) What is the site currently used for? Commercial and employment uses

b) When did this use commence? Over 10 years

c) Please describe the extent of any existing buildings on the site The site is used for a variety of commercial and storage uses

d) What was the site used for prior to the current use? N/A

e) If the site is currently occupied by another individual or organisation, please describe their status (e.g. tenant, leaseholder) and the expected duration of this arrangement.

The premises on the site are subject to lease agreement which are on-going.

f) Please describe the overall level of occupancy: The site currently has several units on the site which are all occupied.

g) What is the proposed use(s) of the site? Employment use h) Should the site be allocated as employment land in the Local Plan, what is the name of the business(es) or organisation(s) which would occupy the premises which are subsequently built?

Site promoted for consideration as a Local Significant Employment Site existing business to be retained

i) Does the site currently have planning permission and if so, would this form the basis of what you intend to deliver on the site? The site currently has several planning permissions relating to existing uses on the site the reference numbers including : 20/1644/CLE, 19/0264/PD56O and17/2489/CLE

j) If the site has a recently lapsed planning permission

(i) please clarify why the permission has been allowed to lapse $N\!/\!A$

and

(ii) do you intend to reapply for a similar scheme which delivers the same amount of development? $N\!/\!A$

4. TIMESCALE

When do you consider the site will be available for development? Within 5 years

On what grounds is this assessment based? The site is already used for employment uses

5. ECONOMIC VIABILITY

a) Has there been interest in the site from any other developer and/or site occupier?

⊠ Yes

🗆 No

If Yes, please provide additional details:

Existing Occupiers like the site, and wish to utlise it, and perhaps expand in the future.

b) Has a developer or you already taken steps toward bringing forward the site for economic development? (If yes, please give details)

⊠ Yes

Planning Applications to regularise the uses and for replacement buildings.

🛛 No

c) How many permanent jobs might be created as a result of development of the site

Retention of existing jobs

6. SITE CONSTRAINTS (Please give as much detail as possible if any of the following affect the site)		
a) Contamination/pollution issues (previous hazardous land uses) N/A	Yes⊡ No ⊠	
b) Environmental issues (e.g. Tree Preservation Orders, SSSIs) N/A	Yes□ No ⊠	
c) Flood Risk N/A Flood Zone 1	Yes⊡ No ⊠	
d) Topography affecting site (land levels, slopes, ground conditions) Flat Site	Yes⊡ No ⊠	
e) Utility Services (access to mains electricity, gas, water, drainage etc) Main service connections	Yes⊠ No □	
f) Legal issues (For example, restrictive covenants or multiple ownership/titles affecting the site) N/A	Yes□ No ⊠	

 g) Access. Is the site accessible from a public highway without the need to cross land in a different ownership to the site? Access to the existing road network If no please provide details of how the site could be accessed. (Without this information the site will not be considered to be deliverable). N/A 	Yes⊠ No □
<i>h) Any other constraints affecting the site</i>	Yes⊠
The site is within the Green Belt, on site barn delisted in 2020.	No □

7. ADDITIONAL INFORMATION
a) What planning reports and other technical information is currently available to support your promotion of the site? (please attach all reports and surveys which are available)
Assessment against Hertsmere Local Significant Employment Sites criteria, key attributes document, red line plan, this form
b) Is there any other information regarding the site that we should be aware of? (if yes, please provide details)
□ Yes
⊠ No

If you require any further assistance completing this form please contact the Planning Strategy Team at local.plan@hertsmere.gov.uk.





Ordnance Survey © Crown Copyright 2021. All Rights Reserved. Licence number 100022432 Plotted Scale - 1:1250. Paper Size - A4



HILFIELD FARM

Hilfield Lane, Radlett, WD25 8DD

Comment
✓ Yes
× No
× No
× No, barn on-site formerly listed, listing revoked 2020
× No
× No, Flood Zone 1
× No
× No
× No
× No
✓ No

Site attributes/policies



Figure 1: Policies Map – Site Located in the Green Belt

Likelihood of flooding in this area

This location is in an area with a low probability of flooding

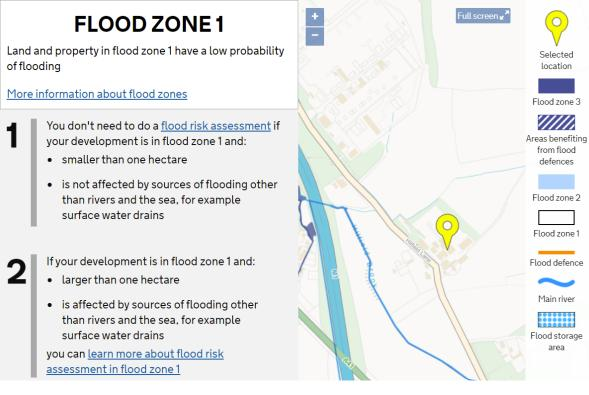
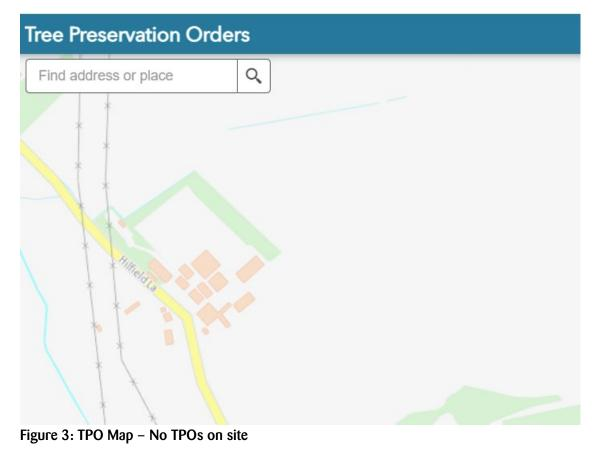


Figure 2: Flood Map



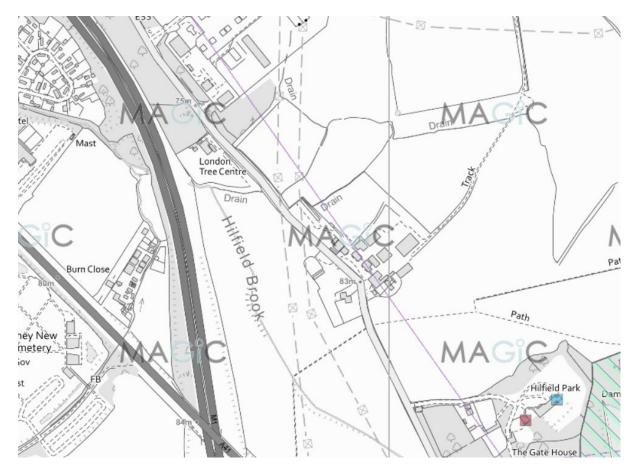


Figure 4: Environmental Designations – No onsite designations



Local Significant Employment Sites Submission – Hilfield Farm

Introduction

This submission has been produced by Warner Planning, on behalf of the Aldenham Estate, and promotes Hilfield Farm for consideration as Local Significant Employment Sites.

The Council considers that maintaining an adequate supply of business accommodation will require a degree of protection over smaller, previously undesignated employment sites. This will help to ensure a supply of smaller sites and business units over the Plan period, recognising the importance of small business units and good quality sites outside of larger Employment Areas.

Locally Significant Employment Sites over 0.25 hectares are identified in Policy CS9 of the existing Core Strategy, following reviews in 2008 and 2010 respectively. Such an approach ensures a degree of protection can be afforded to viable sites and premises with satisfactory access and environmental conditions, ensuring a supply of accommodation to a range of other businesses, including those relying on the local workforce across the Borough. Hertsmere Borough Council have identified a need for local-significant employment sites within the borough to help meet the employment needs of the Borough to 2031. Given the characteristics of Hertsmere as 82% Green Belt, such previously developed sites come under pressure for redevelopment to residential. There is an acute need for such small-scale employment sites that provide opportunities for businesses away from expensive larger employments sites either due to cost or due to conflict due to the type of storage requirements etc.

We believe Hilfield Farm should be allocated as Local Significant Employment Sites. This submission first provides an overview of the site and then we have

assessed the site against the Council's own Local Significant Employment Site Criteria. The site was not considered by the Council in their reviews in 2008 and 2010. Whilst formerly farm holdings the site has diversified in to small scale employment site in the last 15 years, due to changes in agricultural techniques and contract farming arrangements.

The Site

Address: Hilfield Lane, Radlett, WD25 8DD

The Estate has owned the site since 1983. Since the early 1990's the land and buildings at the site have been let out to various individuals and small companies for commercial purposes mainly storage and light industrial uses.



	Unit	Current Use
1	Listed Barn	Barn collapsed in 2020 replace to be sought
2	Potato Barn	Storage
3	Cousins Shed	Storage
4	Peaches Barn	Storage
5	Old Workshop Barn	Storage
6	Yard	Plant
7	Northwest Yard	Outdoor storage
8	Northeast Yard	Plant

9	Old Cow Shed	Office / Warehouse
10	Old Pig Barn	Storage
11	J Building	Storage
12	Gate Building	Storage
13	Drying Shed	Workshop
14	Bunker	
15	1 Hilfield Cottage	Residential
16	2 Hilfield Cottage	Residential
17	Ray's Office	Office
18	Ray's Workshop	Workshop / Storage
19	Jade Barn	Storage
20	Grain Store Left	Workshop / Storage
21	Grain Store Right	Storage / Container
22	Old Hay Barn	Agricultural use
23	Caravan Yard	Outdoor storage

Key Planning Attributes

Attribute / Constraint	Comment
Green Belt	✓ Yes
Within Settlement	× No
Conservation Area	× No
Listed Building	× No, barn on-site formerly listed, listing revoked 2020
Locally Listed Building	× No
Flood Zone	× No, Flood Zone 1
Environmental Designation (such as SPA/SANGS/Wildlife Site)	× No
AQMA	× No
Site-Specific Allocations	× No
Within a Neighbourhood Plan Area	× No
Asset of Community Value	✓ No
<u>Sita attributos (policios</u>	

Site attributes/policies

Planning History

The site has a considerable planning history which demonstrates its importance in employment terms, following;

Reference	Description	Decision	Date
20/1644/CLE	Continued use of units 4, 11, 20 and 21 at Hilfield Farm for storage use (Class B8). Certificate of Lawful Development (Existing).	Grant Lawful Certificate (existing)	Thu 10 th Dec 2020
19/0264/PD56O	Change of use of agricultural building to Class B8 (storage and distribution)	PD56 - Prior Approval not required	Thu 11th April 2019
18/1587/OUT	Development of an energy storage system for a temporary period of 20 years from date of first import/export of electricity to include a battery storage compound, electricity compound, fencing underground cabling and other associated works, hedgerow and tree planting and new access from Hilfield Lane	Refuse Permission	Tue 28th May 2019
17/2489/CLE	Continued use of buildings 2, 3, 9, 13, 19 and Yards 7 & 23 for individual commercial use. Certificate of Lawful Development (Existing)	Grant Lawful Certificate (existing)	Tue 27th February 2018
TP/02/0138	Erection of 15m telecommunications mast together with two transmission dishes, three antennae, equipment cabin and ancillary development. (Notice of installation under Part 24, Class A of the Town and Country Planning (General Permitted Development) Order 1995).	Prior Approval not required	Tue 02nd April 2002
TP/00/0367	Erection of stable building and reduction in hardstanding area and creation of arena area	Grant Permission	Tue 30th May 2000

	(letter containing additional		
	information received 17/5/00).		
TP/99/1137	Erection of stable building and alteration to existing hardstanding area.	Refuse Permission	Mon 22nd November 1999
TP/99/1119	Retention of gates and associated piers with lanterns deleted and increased 'greensward' area.	Refuse Permission	Thu 17th February 2000
TP/99/1138	Erection of stable building and retention of existing hardstanding area	Refuse Permission	Thu 17th February 2000
TP/00/0367	Erection of stable building and reduction in hardstanding area and creation of arena area (letter containing additional information received 17/5/00).	Grant Permission	Tue 30th May 2000
TP/99/1137	Erection of stable building and alteration to existing hardstanding area.	Refuse Permission	Thu 17th February 2000
TP/99/1119	Retention of gates and associated piers with lanterns deleted and increased 'greensward' area.	Refuse Permission	Thu 17th February 2000
TP/99/1138	Erection of stable building and retention of existing hardstanding area.	Refuse Permission	Thu 17th February 2000
TP/99/1121	Retention of gates and associated piers with lanterns deleted.	Grant Permission	Thu 17th February 2000
TP/99/1139	Erection of stable building and retention of majority of existing hardstanding area. Incorporation of land into residential curtilage.	Refuse Permission	Thu 17th February 2000
TP/94/0030	Erection of portal frame steel building for general agricultural use (Application for Determination of Agricultural Development)	Agricult Pr Det – refusal	Thu 10th March 1994

TP/93/0011	Conversion of timber barn to dwelling and extension to provide ancillary accommodation.	Grant Permission	Tue 09th March 1993
TP/87/1381	Restoration & change of use of existing barn_ erection of bedroom wing & separate garage outbuilding_ all to provide 1 residential unit.	Approval	Thu 17th March 1988
TP/87/1382	Conversion of listed building to dwelling and extension to listed building for ancillary accommodation amended plans received 22/02/88.	Grants Consent	Thu 17th March 1988

Local Significant Employment Site Assessment

HILFIELD FARM	
Hilfield Lane, Radlett, WD25 8DD	
Number of known businesses / units	23 Units
at site:	
Is site over 0.25 hectares in size?	Yes, 2.2 hectares
Current use class:	Mix of commercial uses
Is there permission for a change of use / any other relevant planning history?	Yes several planning permission relating to a change of use from agricultural to commercial use/B8 Class use
	Please see above
Age of the site:	Used for commercial since the late 1980s
Condition of the site (1-5):	3/4 - the owner is going through several improvements to the site which is raising the quality and visual appearance of the site
Visual impact of the site (1-5):	3
Are there small business units?	Yes
How many small business units are there on site?	18
Does the site have the potential to help reduce unemployment amongst those with lower-level skills?	Yes
Did the site appear vacant / to have been marketed for a long time?	No
Proximity of residential dwellings / other potentially conflicting land uses, including retail:	The adjacent residential dwellings are within the estates ownership
Suitability of the overall relationship with adjoining land uses (1-5):	4
Is there adequate infrastructure to facilitate vehicular access?	Yes
Approximate number of parking spaces:	60
Is the site compliant with non- residential parking standards?	Yes
is there direct or indirect access to a strategic motorway / primary trunk	Yes, Close to A41 and M1 and M25

road / main distributor road /	
secondary distributor road?	-
Impact on the road network and	5
other road users (1-5):	
Highways Comment:	The site has good access from a
	principal road
Ease of access using public transport	1
(1-5):	
Is the site at risk of flooding?	No
Are there any policy designations on	Yes-Green Belt
the site?	
Impact on biodiversity / geo-diversity	No
/ the water environment:	
Is there a history of complaints to	No
the Council's Environmental Health	
department concerning the site?	
Overall impact on the environment	5
(1-5):	
Comments:	The site provides support to a
	number of local businesses which
	provide an important role in the local
	economy – such a film and television
	lighting, construction materials, local
	ground maintenance companies (who
	undertake work for HBC)
	UNUCITARE WUR TULTIDE)

Conclusion

This document demonstrates that the site is currently used for commercial purposes and meets the criteria for a Local Significant Employment Site. The sites are in a single ownership and are used by a several local small business. The protection of such sites help the Council meet its local employment needs and meet the requirements of the NPPF (2019). The site is used by several local businesses – supporting a number of local industries such as film and television, construction, aviation and landscaping.

We therefore respectfully request that the Council considers Hilfield Farm as Local Significant Employment Site within the emerging Hertsmere Local Plan.

We look forward to working with the Council to secure the allocation which will make a significant contribution to the local community and economy of Hertsmere. We would be happy to meet with the Council, provide any additional information and secure a site visit as required.